# Stone Hunting

# Stone Hunting

How?





Simple - Mark, cut, dig and find the rock!

OK – so there is a little more involved than that......

# Research

Original Federal Notes


County Surveyor Record

Private Surveys

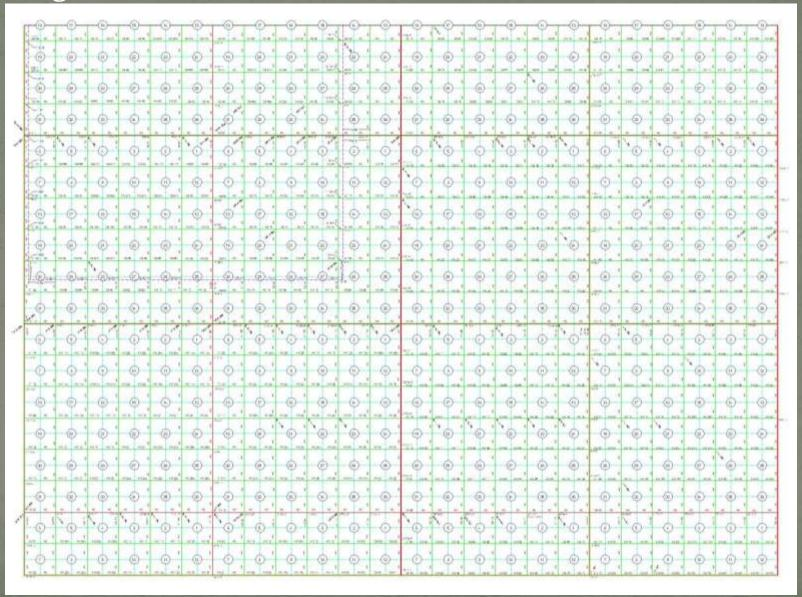
Deed descriptions

Aerial Photos - 1939 set is most useful.

#### Original Federal Surveyors




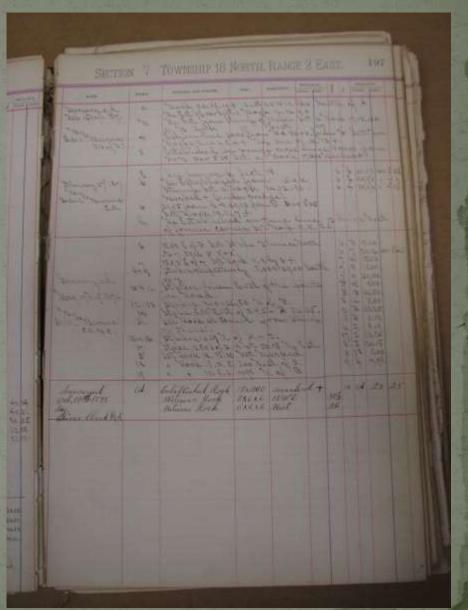
#### Original Federal Dimensions and Dates




40		9		40		40		94	
	(2	6)	(2	5)	(3	30)	(2	9)	
40		64		40		04	40	64	
)9	40.07	40.08	40.27	40.28	42.45 42.88 S	40	40	40	40.
94		40		40	_	40		40	
	(3	5)	(3	6)	(3	1)	(3	2)	
40		04		40		04		6	7724
C 141	40	40	40	40	43.14	40 190 lks W	40	40 242 Ms W	40
Jks W		150 lks W	STONED STONED	37.46 -2.54 34.92		0	TIMBINET		
34.79	(	(0)			6			36.25	
	(2	/		1)		6)	(;	5)	
40		4		04	54 lks N	04		04	
2	40.16	40.16	40.05	40.05	43.25	40.00	39.85	39.85	40.7
40		9		40	THAINES	04		9	
	(1	1	(1	2)		7)	(8	3)	
40		9		40		9		94	
6	40.18	40.18	40.20	40.20	42.75	40.00	39.875	39,875	40.7
					al post				
9		9		04		04		04	
	(1	4)	(1	3)	(1	8	(1	7)	
40		40	100	40		40		40	

### County Surveyor Records






Reconnaissance – Google Earth Plot



### Evidence



Are fences good and reasonable evidence of section lines?

Are fences good and reasonable evidence of section lines?

YEP! They sure are.

Are fences good and reasonable evidence of section lines?

YEP! They sure are.

# Quick Quiz #2

Are Boone County corner stones usually right in line with the fence?

Are fences good and reasonable evidence of section lines?

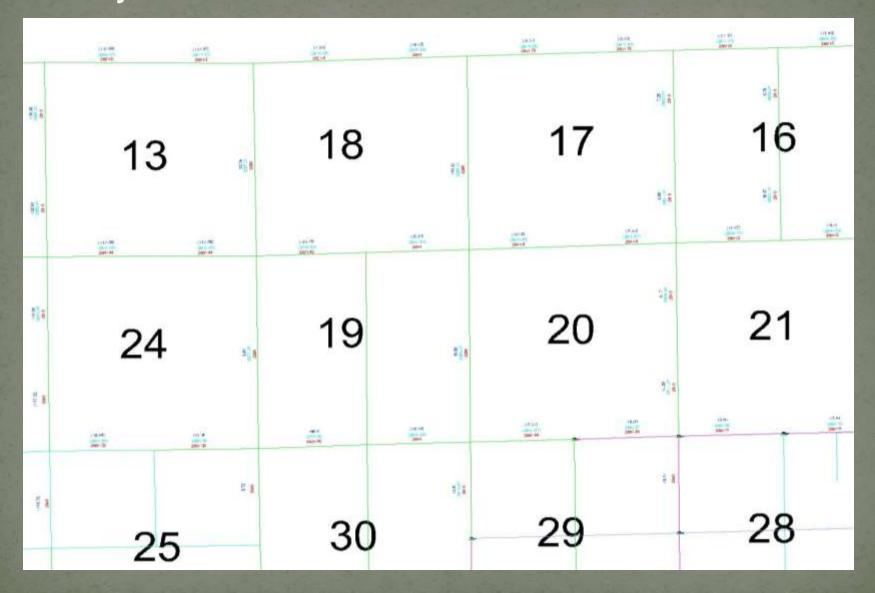
YEP! They sure are.

# Quick Quiz #2

Are Boone County corner stones usually right in line with the fence?

NO! They tend to be slightly on one side or the other.

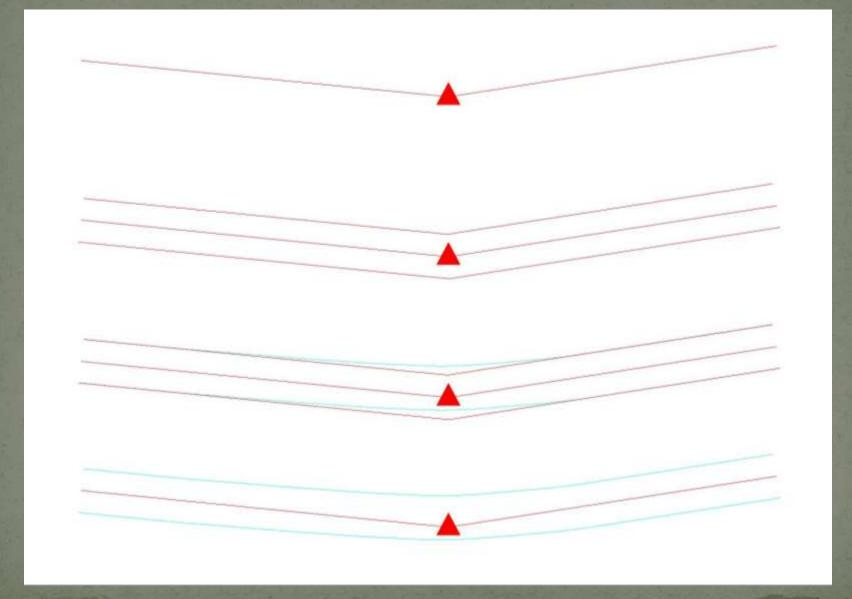
## Analysis



Dead Reckoning



## The Magical, Mobile Gravel Road









































We star war of H El Sof anaibanis and Wall all 200 Jugar 24 " " " 1 12 6 37 " " wild - bush stor " G claud so tead, the claim is town therebut proport was ale where where 54 The ward ward we On Random But bests 26435 teas Surar willow Swamp 13.00 19.50 get the bane 40.00 Temporary Uto Let Corner 3N + Kl sinisa ? Etus vietus 51.00 Intersected N+bline 120 that I of post 80,15 Jand Send & met - Thin 2" rate - Beech as It walle W who wigh itenargreebout Hall will TREM sing amod exte beterred emorib un 81 stall H D 33.88 a desiles mont vernos test of 80.04 Red Dak 34m diano tos & 40 % 5 the dist 40 36 Oak 28 " " " X 64 W 47 . " 62,20 a Pray Osla 15 " " 80,15 Section bonuss.



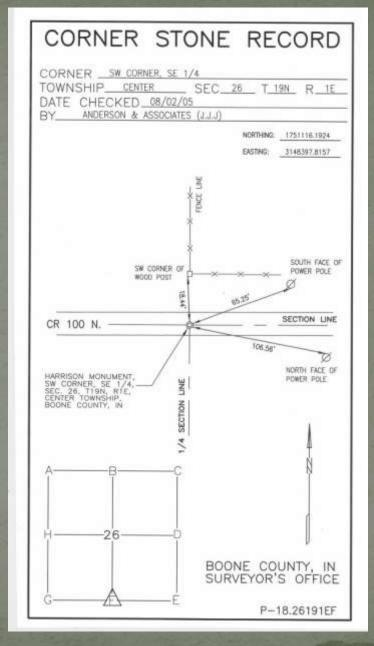
	-		100		-		H
The state of the s	2	The same	The state of	1	18	1 H 1 1 1 1 1 1 1 1 1 1 1 1 1 1 1 1 1 1	١
Shirt State	7 7	Mary Ha	Solar Services	E STATE	24%		۱
1	Trade by	The se	T.	100	18 18 18 18 18 18 18 18 18 18 18 18 18 1	100 E 10	۱
\$ 00	the 20 separate of the second	The state of the s	to a state of the	to the state of th	The state of the s		· · · · · · · · · · · · · · · · · · ·

3		3	30			6	3 (14)
	INDEX.	WITNESS AND CORNER.	SIZE.	DIRECTION.			
	200.000	TAXABLE AND COMMIN.	Children	PIACTION			
-	3	Posting Leading	24	3 8 80 2 M		M	10 to 48500
200	12	Ke belablished	to mark	at, in	us!		3 4 300
		Fit a Bock 16.13	what, a	w top			N DHOS
		Elin	"Gino	Nooth		31	
	9	Re Established	2 "	J(23 K		82	7 2 12
		The state of the s	from I	no 1	an		
1		Leta Rock 11.6. by	tour pro	is prom	10		
		Chr gak	6	3.44.8		32	3 3 3 3

SECTION	35	TOWNSHIP 19	NORTH	, RANGE 1	EAST	309
DATE	INDEX.	WITHOU AND CORNER.	SIXE	DIRECTION DISTA	port I	S Chille Little
Milliani Bush )  Luncing Sucher 1967  Selet Mill Burns  124 216 756	4 5	State Beech	10 6 20 13 13 13 13 13 13 13 13 13 13 13 13 13	NO SON	25 II 34 4 50k 5 22k L	\$ 46.16 424 6 20.05 4 20.65

## CORNER STONE RECORD CORNER NE NUT TOWNSHIP CENTER SEC 35, T 19, N. R IE DATE CHECKED JULY 1968 BY \_ HAROLD & J.R. (NO STONE) 100N END Post SEC. 35. BOONE CO., IND.

SURVEYOR'S OFFICE




26 -14528 14756 14527 \* 14755 +10.7 2050.7 2640 +6.4 2646 2640 +7.2 14526 -1.6 2852.5 2843.1 14525 2645.28 14566 14565 14563 2644.62

35



## CORNER STONE RECORD CORNER NE NUT TOWNSHIP CENTER SEC 35, T 19, N. R IE DATE CHECKED JULY 1968 BY \_ HAROLD & J.R. (NO STONE) 100N END Post SEC. 35. BOONE CO., IND.

SURVEYOR'S OFFICE






























## Stone Hunting


A Fine Sport






















































































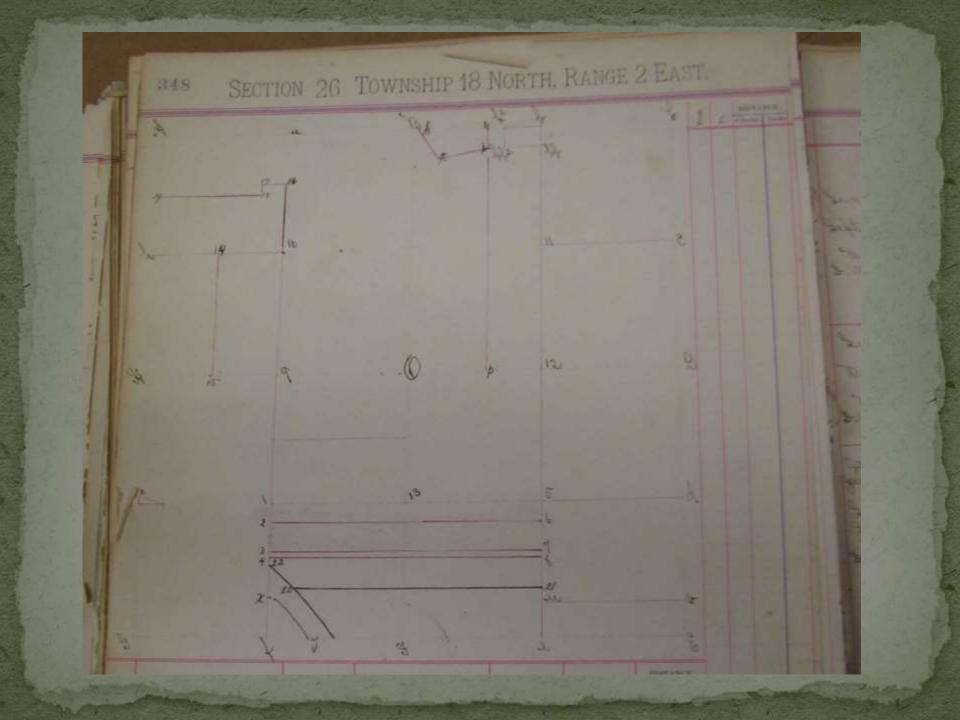












D. ET. 2.2 States M. H. M. James G. Bart 6.5. B.6,
By Thomas W. Hudesty
Stept Grobert J. Coully & Long W. Keeney le. Co.

march 14+15-1894 William U, Lane C.S.B.C Johns W. Huckstof. 到外太. nomas H. Shelburn Robert J. Balley 3 Chrimmen

